Stockinbingal Floods

Hoskins Street Bridge. People on bridge unknown.



Bland Creek. Southside of railway bridge.



Between railway bridge and old road bridge in Hoskins Street.



Taken from old road bridge in Hoskins Street.




Bland Creek. Old road bridge looking towards Ellwood Street. Photo taken from back of 9 Martin Street.



Bland Creek in flood. The railway bridge.



The Bland Creek looking south from balcony of Commercial Hotel.



Taken from old bridge - Ellwood Street off to left. Fred Smith and Charlie Kelly wading towards bridge.



Taken from old bridge in Hoskins' Street looking along Ellwood Street.



Railway bridge in background.



Bland Creek in flood.




Old footbridge over Dudauman Creek.



Hibernia Street, taken from balcony of Commercial Hotel. Silo's on the far right.



Bland creek in flood, taken from back of 19 Martin Street.



Road Bridge. Bland Creek flooded.



Flooded Bland Creek under the railway bridge.



New road bridge in background.



Bland Creek in flood.



Bland Creek in flood, rail bridge in background.



Geraldra Street looking towards bridge.



Flood under new bridge.



Bland Creek in flood from the new road bridge.



Bland Creek in flood.



Bland Creek in flood.



Taken in lane behind 32 Hibernia Street.



Bland Creek in flood.



The house is number 4 Wood Street.



The corner of Dudauman and Wood Streets.



Old road bridge after the flood.



Corner of Wood and Dudauman Streets




9 Geraldra Street.



Boyd's Home, 1 Wood Street.



Corner of Wood and Geraldra Streets looking north towards Catholic Church.



Taken from Hibernia Street roadway.



Bland Creek flooded with old bridge in background.



Looking up Dudauman Street, past the pub.



Wood Street with Post Office in the background.



Shops Flooded. Corner of Hibernia and Dudauman Streets.

